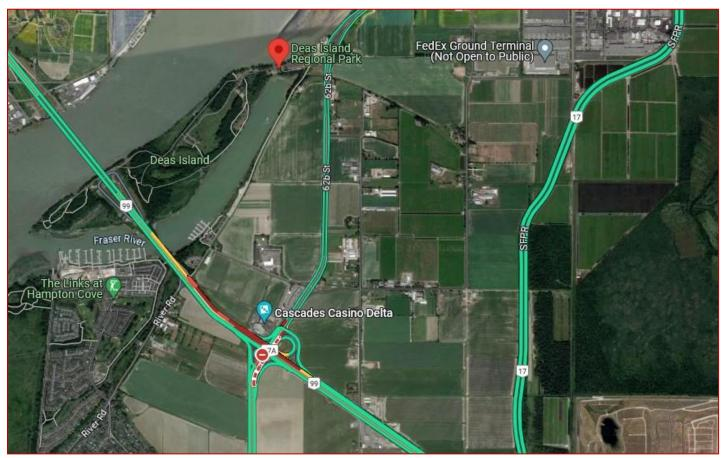


<u>Routes To Deas Island Regional Park From Vancouver / Richmond / Burnaby / North Vancouver & From BC Ferries</u> (Tsawwassen Ferry Terminal) & From Canadian Border & From Fraser Valley



Close-Up Of Hwy-99 & Hwy 17A & River Road & 62B Street Access To Deas Island Regional Park



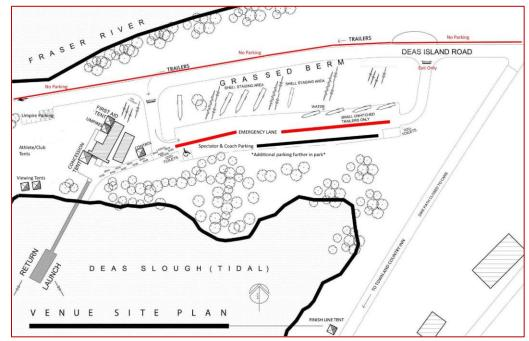
Dining In Richmond / Delta Nearby To Deas Island Regional Park



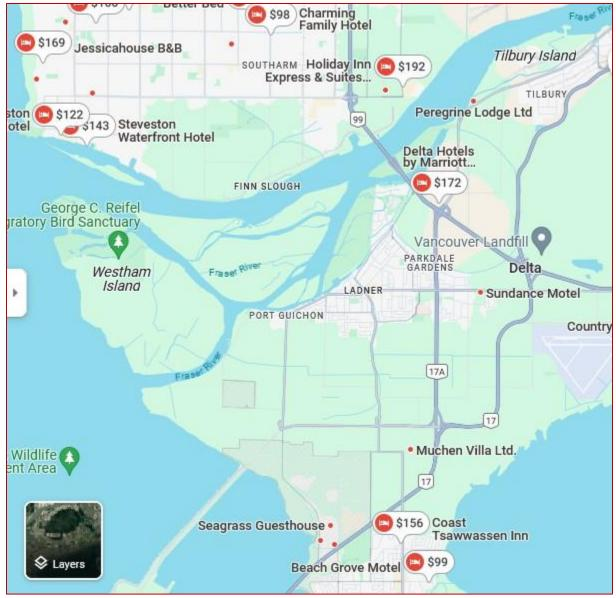
Deas Island Regional Park Landmarks Including Deas Island Boat Launch (Picnic Area), Deas Island Millennium Trail Parking, Delta Millennium Trail, Burrvilla Heritage Home, Inverholme Schoolhouse, Deas Island Tower, and Deas Island Viewpoint



Deas Slough / Channel Rowing Regatta Racecourse (6 Lanes) - CORA Will Be Using Northern / Top 500M Of Racecourse



Deas Island Regional Park Venue Map With Parking & Canoe Unloading / Rigging & Finish Line Officials & Canoe Launching



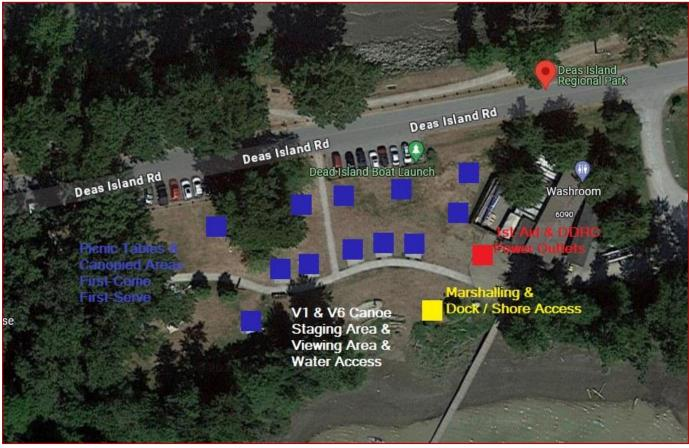
Accomodation In Tsawwassen / Richmond / Delta Nearby To Deas Island Regional Park



Deas Island Millennium Trail Gravel Parking Lot Entry / Exit With General Car Parking & V1 Parking / Unloading / Rigging & OC6 Unloading / Rigging



Deas Island Regional Park Public Washrooms On Either Side Of Deas Island Road West Of Event Venue



Deas Island Boat Launch (Picnic Area) Venue Map As Approved By Metro Vancouver Regional District (MVRD) – 8 Picnic Tables Available First-Come-First-Serve & BYO Canopies - First Aid & DDRC Electrical Outlets Canopy - Marshalling & Dock Access Canopy - Canoe Staging & Water Access & Viewing Area (NO CANOPIES)

NORTH L Ł ι L L Ŀ A A A A A A N Eastside N Eastside N Eastside Eastside N Eastside N Eastside N Eastside Lane 2/ Ε Lane 3/ E Lane 4/ E Lane 5 / Lane 6 / Lane 6 / Lane 1/ E E E Westside Westside Westside Westside Westside Westside Westside Lane 0 Lane 1 Lane 2 Lane 3 Lane 4 5 Lane 5 Lane 7 1 2 з 4 6 Line 1 Line 2 Line 3 Line 4 Line 5 Line 6 Line 7 ĸ A Northeast Northeast Northeast Northeast Northeast Northeast Northeast (Red) (Dark Blue) (Yellow) (Green) (Orange) (Purple) (Silver Blue) 250M-0M 230M-0M 250M-0M 250M-0M 250M-0M 250M-0M 250M-0M Line 1 Line 2 Line 3 Line 4 Line 5 Line 6 Line 7 Southwest Southwest Southwest Southwest Southwest Southwest Southwest (Dark Blue) (Yellow) (Red) (Green) (Orange) (Purple) (Silver Blue) Line 2 Line 1 Line 3 Line 4 Line 5 Line 6 Line 7 Northeast Northeast Northeast Northeast Northeast Northeast Northeast (Orange) (Dark Blue) (Yellow) (Red) (Green) (Purple) (Silver Blue) 500M-250M 500M-250M 500M-250M 500M-250M 500M-250M 500M-250M 500M-250M Line 1 Line 2 Line 3 Line 4 Line 5 Line 6 Line 7 Southwest Southwest Southwest. Southwest Southwest Southwest Southwest (Orange) (Dark Blue) (Yellow) (Red) (Green) (Purple) (Silver Blue) SOUTH Deas Island 2024 Racecourse Sprints Turn Buoy Flags Diagram North-To-South Designating 6 Lanes With Flags Going West-To-East As Dark Blue, Yellow, Red, Green, Orange, Purple, Silver Blue

Deas Island 2024 Racecourse Sprints Turn Buoy Flags Diagram



Deas Island Boat Launch (Picnic Area) With 9 First-Come-First-Serve Picnic Tables



Delta Deas Rowing Club (DDRC) Clubhouse / Boathouse With Outside Electrical Outlets & Adjacent Delta Outrigger Kanu Association (DOKA)



Deas Island Regional Park Floating Dock



Deas Island Regional Park Floating Dock & Picnic Tables & Deas Slough / Channel